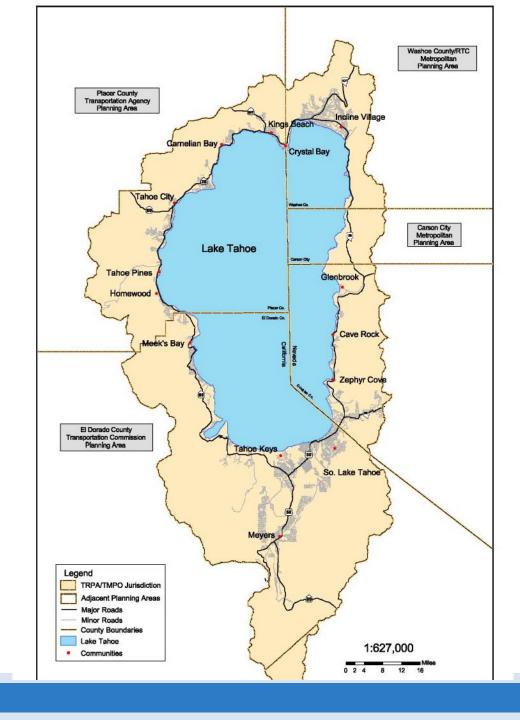




2 states: CA, NV (183 state legislators)


5 counties/ 1 city (30 locally elected officials)

Federal Government





1960s Development Culture



- Buildout projected population up to 750,000
- Complete with a bridge across Emerald Bay





REGIONAL PLAN











LINKING TAHOE REGIONAL TRANSPORTATION PLAN

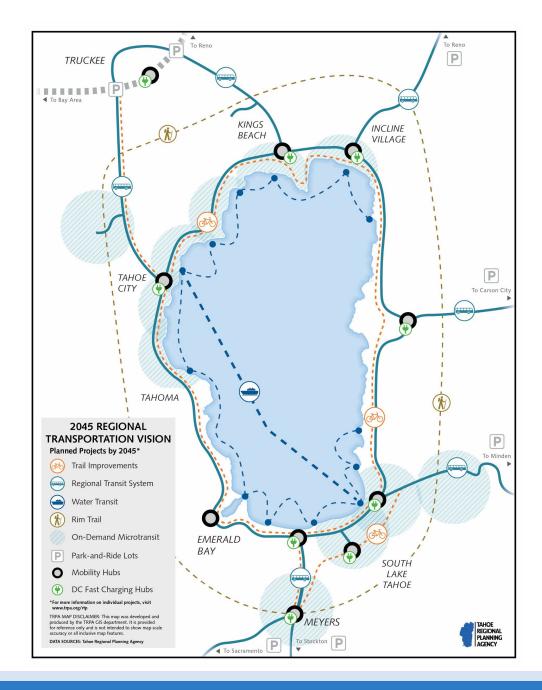






Regional Transportation Plan Vision

Tahoe's transportation system is interconnected, inter-regional, and sustainable, connecting people and places in ways that reduce reliance on the private automobile.





Transit

• Enhanced and Free to user Transit

Trails

• Complete the **Tahoe Trail and connections**

Technology

• Utilize **new technology** to provide options for travel

Corridors & Communities

- Align priorities with funding
- Enhance transportation access to regional hot spots



Tahoe Transportation District Background

Tahoe Transportation

- The Tahoe Transportation District (TTD) created by Article IX of the 1980 Tahoe Regional Planning Compact
- TTD and TRPA are the two agencies who are responsible for leading regional transportation for the Lake Tahoe Region.
- Other transportation partners at Tahoe are the local governments, the two state departments of transportation, and the private sector.

