State Route 28 Corridor Plan Implementation Chimney Beach Trailhead Upgrade Project

Governing Board

August 23, 2023



State Route 28 Corridor Management Plan

5 interrelated Goals

- Protect Lake Tahoe
- Improve public safety
- Promote economic vitality
- Enhance the visitor experience
- Expand transportation choices



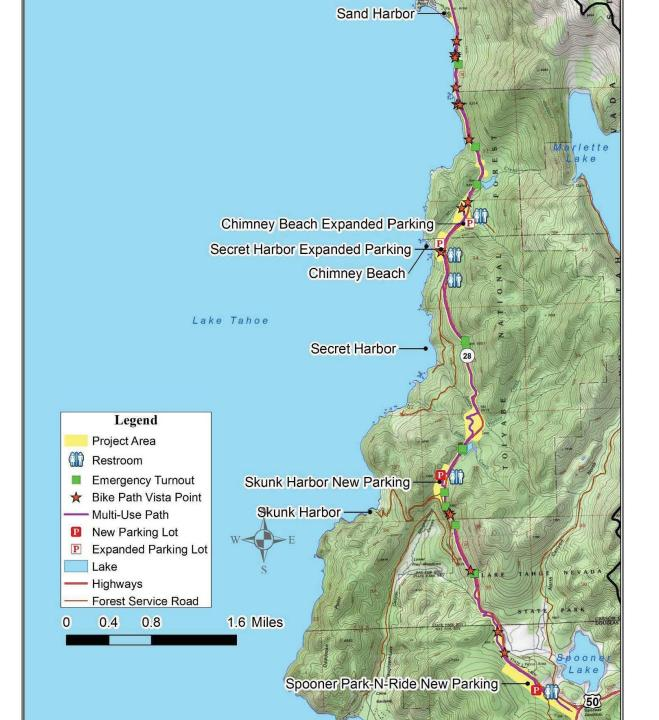




SR-28 Shared Use Path, Parking, Safety and Environmental Improvements Project EA/IEC

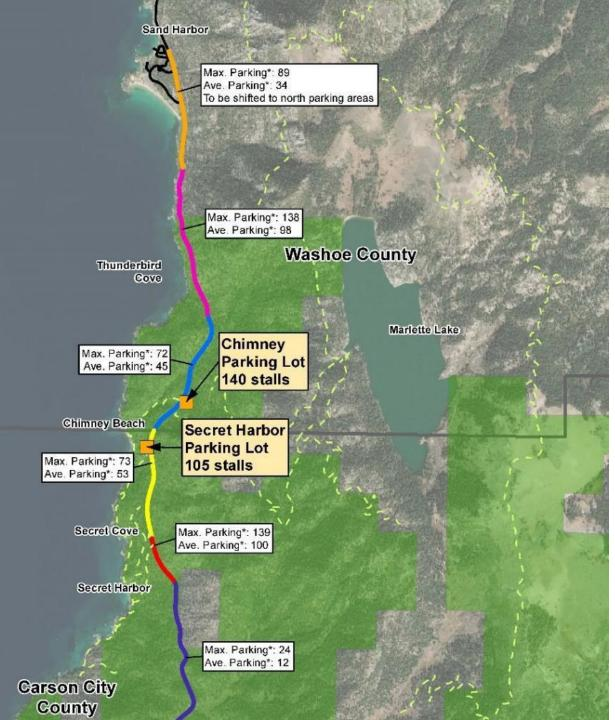
- Replacement Parking
- 8 miles of the Stateline to Stateline Shared Use Trail
- Transit
- Vista Points
- Permanent Aquatic Invasive Species Inspection Station





State Route 28 Corridor Proposed Action





Chimney Beach Trailhead Replacement Parking

- 21 Existing spaces
- 109 New spaces
- 130 Total Spaces

SR-28 Extended No Parking Zone

- Thunderbird Cove 98-138 vehicles
- Chimney Beach 45-72 vehicles



Chimney Beach Trailhead Upgrade Project Phase One

- 130 Replacement Parking Spaces
- Extend No Parking Zone
- Amend the SR 28 Interlocal Agreement







Chimney Beach Trailhead Upgrade Project Phase Two

- Restrooms
- Trash Facilities
- Signage
- Transit pullout
- SR-28 Crossing
- Bicycle Racks









Chimney Beach Trailhead Improvement Project Schedule

Phase One Implementation: Summer 2023/24Phase Two Planning and Design: Winter 2023/24Phase Two Implementation: Summer 2024



SR 28 Corridor Future Projects

- Intelligent Transportation System (ITS)
- Parking Management
- 8 miles of Shared-Use Trail
- Secret Beach Parking Lot
- Spooner Mobility Hub and Permanent Aquatic Invasive Species Inspection Station









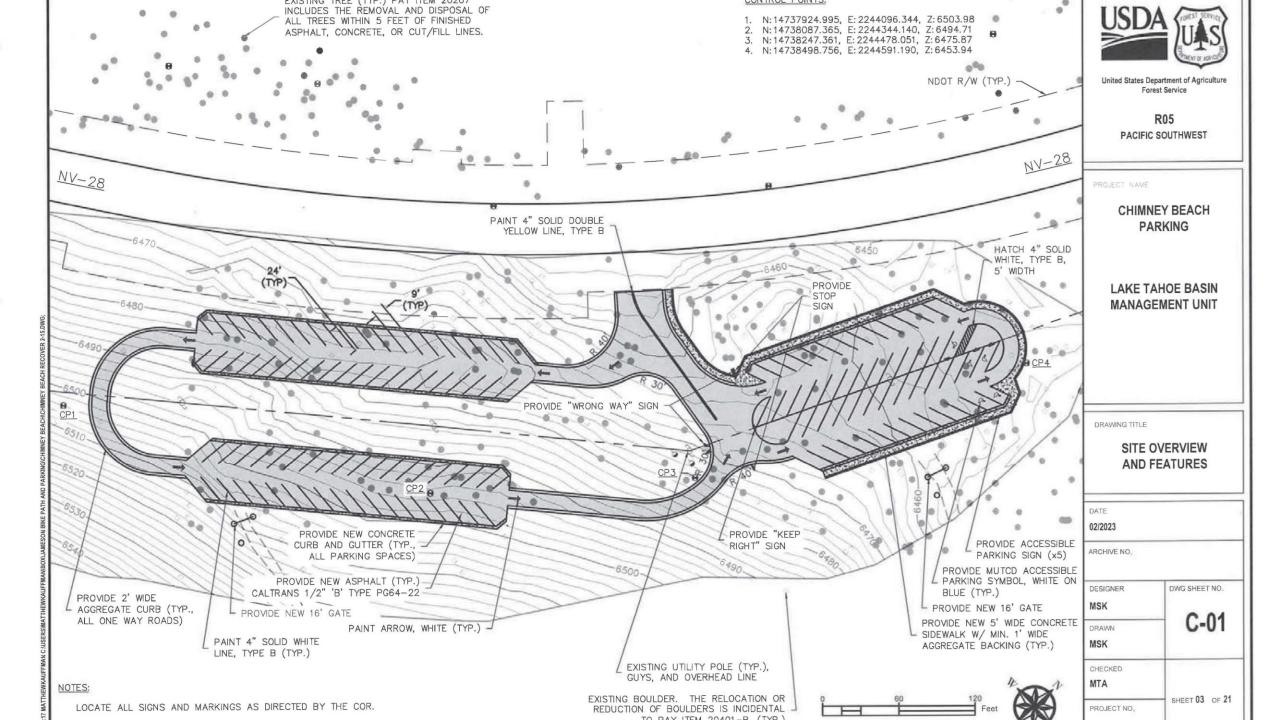
Tahoe Transportation District

and the second s



Questions?





Successful pilot project at Sand Harbor



