19 REFERENCES AND PERSONS CONSULTED

Executive Summary

- Beachler, M., and D.F. Hill. 2003. Stirring up trouble? Resuspension of bottom sediments by recreational watercraft. *Lake and Reservoir Management* 19(1):15–25.
- Taylor, K. 2002. *Investigation of Near Shore Turbidity at Lake Tahoe*. University and Community College System of Nevada; Desert Research Institute.
- U.S. Army Corps of Engineers. 1993. Boating Impact Study, Fox River, Chain O'Lakes: Environmental Impact Statement, Volume 1. Available: https://books.google.com/books?id=seE0AQAAMAAJ. Accessed 31 January 2018.
- Tahoe Regional Planning Agency. 2004. *Lake Tahoe Shorezone Ordinance Amendments Draft ElS*. Appendix H: Soil Conservation/Littoral Processes/SEZ.
- Stanton, A. and B. Pavlik. 2009. Implementation of the Conservation Strategy for Tahoe Yellow Cress (Rorippa subumbellata) 2008 Annual Report. Prepared for the Tahoe Yellow Cress Adaptive Management Working Group. Prepared by BMP Ecosciences. San Francisco, CA. March.

Chapter 1, "Introduction"

- Beauchamp, D.A., W.A. Wurtsbaugh, B. Allen, P. Budy, R. Richards, and J. Reuter. 1991. *Lake Tahoe Fish Community Structure Investigations: Phase II Report*. University of California, Davis/Utah State University.
- ——. 1994. Summer Habitat Use by Littoral-Zone Fishes in Lake Tahoe and the Effects of Shoreline Structures. *North American Journal of Fisheries Management* 14:385–394.
- Byron, E.R., B. Allen, W. Wurtsbaugh, and K. Kuzis. 1989. *Final Report: Littoral Structure and Its Effects on the Fish Community of Lake Tahoe*. University of California, Davis/Utah State University.

Tahoe Regional Planning Agency. 2017 (April). Linking Tahoe: Regional Transportation Plan.

TRPA. See Tahoe Regional Planning Agency.

Chapter 2, "Description of Proposed Project and Alternatives"

- Allen, B., and J. E. Reuter. 1996. Shorezone Spawning in Lake Tahoe: The Effects of Shorezone Structures and Associated Activities on the Spawning Success of Native Minnows. Report to the Tahoe Regional Planning Agency. University of California, Davis, Tahoe Environmental Research Center.
- Beauchamp, D.A., W.A. Wurtsbaugh, B. Allen, P. Budy, R. Richards, and J. Reuter. 1991. *Lake Tahoe Fish Community Structure Investigations: Phase II Report*. University of California, Davis/Utah State University.
- ——. 1994. Summer Habitat Use by Littoral-Zone Fishes in Lake Tahoe and the Effects of Shoreline Structures. *North American Journal of Fisheries Management* 14:385–394.
- Byron, E.R., B. Allen, W. Wurtsbaugh, and K. Kuzis. 1989. *Final Report: Littoral Structure and Its Effects on the Fish Community of Lake Tahoe*. University of California, Davis/Utah State University.

Reclamation. See U.S. Bureau of Reclamation.

Tahoe Regional Planning Agency. 2004. Appendix H, Visual Assessment Tool for the Review of Projects Located within the Shoreland. In <i>TRPA Design Review Guidelines</i> .
——. 2011. Criteria for Screening Shorezone Applications for Acceptance and Processing. Available: http://www.trpa.org/wp-content/uploads/Screening_Criteria.pdf.
———. 2014 (May). Lake Tahoe Region Aquatic Invasive Species Management Plan, California-Nevada. Available: http://www.trpa.org/wp-content/uploads/01_Updated_Lake-Tahoe-AIS-Management-Plan_Final_July-2014.pdf.
——. 2016. 2015 boat records collected during aquatic invasive species inspections. Provided by Kenneth Kasman, Research & Analysis Division manager of the Tahoe Regional Planning Agency.
——. 2017a. Inventory of Boat Rental Concessions.
——. 2017b (April). Linking Tahoe: Regional Transportation Plan and Sustainable Communities Strategy. Available at: http://www.trpa.org/regional-plan/regional-transportation-plan/. Accessed February 12 2018.
TRPA. See Tahoe Regional Planning Agency.
U.S. Bureau of Reclamation. 2015 (December). <i>Truckee Basin Study: Basin Study Report</i> . Available: https://www.usbr.gov/watersmart/bsp/docs/finalreport/truckee/tbsbasinstudy.pdf.
Chapter 3, "Approach to the Environmental Analysis" 9th Cir. 1980. City & County of San Francisco v. U.S., 615 F.2d 498, 501
——. 2000. American Rivers v. Federal Energy Regulatory Commission, 201 F.3d 1186, 1194
D.D.C. 1983. Nat'l Res. Defense Council v. Vaughn, 566 F.Supp. 1472, 1476
——. 1991. Overseas Shipholding Group, Inc., v. Skinner, 767 F.Supp. 287, 299
California Supreme Court. 2013. Neighbors for Smart Rail v. Exposition Metro Line Construction Authority 5 Cal.4th 439.
Tahoe Regional Planning Agency. 2008 (October). Volume IV Addendum to the EIS for the Lake Tahoe Shorezone Ordinance Amendments. Available: http://www.trpa.org/wp-content/uploads/Vol_IV_Draft_10-15-08.pdf.
——. 2017. Meeting Materials: Steering Committee—Buoys and Buoy Fields.
TRPA. See Tahoe Regional Planning Agency.
Chapter 4, "Land Use" Bettinger, Alyssa. 2018a. February 13, 2018—email to Tiffany Lunday of Ascent Environmental regarding residences located on littoral parcels at Lake Tahoe.
——. 2018b. February 7, 2018—email to Adam Lewandowski of Ascent Environmental regarding the linear feet of shoreline in each county around Lake Tahoe and linear feet of shoreline by private and public ownership around Lake Tahoe.
Tahoe Regional Planning Agency. 2017 (April). Linking Tahoe: Regional Transportation Plan.
——. 2018. TRPA 2018 Geographic Information Systems littoral parcel data.

TRPA. See Tahoe Regional Planning Agency.

Chapter 5, "Fish and Aquatic Biological Resources"

- Abel, K.W., and J.T. Duffy-Anderson. 2005. A Synthesis of Impacts of Piers on Juvenile Fishes and Selected Invertebrates in The Lower Hudson River. Institute of Marine and Coastal Sciences. Contribution #2005-13. August 2005.
- Allen, B.C., and J. Reuter. 1996 (September). Shorezone Spawning in Lake Tahoe: The Effect of Shorezone Structures and Associated Activities on The Spawning Success of Native Minnows. Report to the Tahoe Regional Planning Agency.
- Alumbaugh, A.E. 1996. Hooking Mortality of Largemouth Bass Caught on Controversial Artificial Lures and Live Bait-Lake Ray Roberts, Texas. University of Texas Masters Thesis. 51 pp.
- Alexander, M.T. and R.C. Wigart. 2013. Effect of Motorized Watercraft on Summer Nearshore Turbidity at Lake Tahoe, California-Nevada. *Lake and Reservoir Management* 29(4):247-256.
- Arkoosh, M.R., E. Casillas, E. Demons, A.N. Kagley, R. Olson, P. Reno, and J.E. Stein. 1998. Effect of Pollution on Fish Diseases: Potential Impacts on Salmonid Populations. *J. Aquatic Animal Health* 10:182-190.
- Arlinghaus, R., S.J. Cooke, J. Lyman, D. Policansky, A. Schwab, A. Suski, S.G. Sutton and E.B. Thorstad. 2007. Understanding the Complexity of Catch-and-Release in Recreational Fishing: An Integrative Synthesis of Global Knowledge from Historical, Ethical, Social and Biological Perspectives. *Reviews in Fisheries Science* 15:75-167.
- Balk, L., G. Ericson, E. Lindesjoo, I. Petterson, U. Tjarnlund, and G. Akerman. 1994. Toxic Effects of Outboard Motor Emissions on Fish. In Crawford, R.E., N.E. Stolpe and M.J. Moore (eds) The Environmental Impacts of Boating; Proceedings of a Workshop held at Woods Hole Oceanographic Institution, Woods Hole, MA USA. December 7-9, 1994. Technical Report, March 1998.
- Bash, J., C. Berman, and S. Bolton. 2001. *Effects of Turbidity and Suspended Solids on Salmonids*. Final Research Report. Washington State Transportation Center. Center for Streamside Studies, University of Washington, Seattle, WA.
- Beauchamp, D.A., W.A. Wurtsbaugh, B.C. Allen, P. Budy, J. Reuter. 1990. Lake Tahoe Fish Community Structure Investigations: Phase II Report.
- Beauchamp, D., W. A. Wurtsbaugh, B. Allen, P. Budy. R. Richards and J. Reuter. 1991. *Lake Tahoe Fish Community Structure Investigations Phase III Report*. Institute of Ecology, Division of Environmental Studies, University of California, Davis. 116 p.
- Beauchamp, D.A., Allen, B.C., Richards, R.C. 1992. Lake Trout Spawning in Lake Tahoe: Egg Incubation in Deepwater Macrophyte Beds. *North American Journal of Fisheries Management* 12:442-449.
- Beauchamp, D.A., E.A. Byron, and W.A. Wurtsbaugh. 1994a. "Summer Habitat Use by Littoral-Zone Fishes in Lake Tahoe and the Effects of Shoreline Structures." *North American Journal of Fisheries Management* 14:385–94.
- Beauchamp, D. A., P.E. Budy, B.C. Allen, and J.M. Godfrey. 1994b. Timing, Distribution, and Abundance of Kokanees Spawning in a Lake Tahoe Tributary. *Great Basin Naturalist* 54(2):130-141
- Bickel, S.L., J.D. M. Hammond. K. W. Tang. 2011. Boat-generated Turbulence as a Potential Source of Mortality Among Copepods. *Journal of Experimental Marine Biology and Ecology*. 401:105-109.

Bjornn, T. C., and D. W. Reiser. 1991. Habitat Requirements of Salmonids in Streams. Pages 83–138 in W.R. Meehan, ed. *Influences of Forest and Rangeland Management on Salmonid Fishes and their Habitats*. Special Publication 19. Bethesda, MD: American Fisheries Society.

- Black, J., A. Maccubbin, and C. Johnston. 1988. Carcinogenicity of Benzo(α)pyrene in Rainbow Trout Resulting from Embryo Microinjection. *Aquatic Toxicology* 13:297-308.
- Blanc, A.M., L.G. Holland, S.D. Rice, C.J. Kennedy. 2010. Anthropogenically Sourced Low Concentration PAHS: In Situ Bioavailability to Juvenile Pacific Salmon. *Ecotoxicology and Environmental Safety* 63: 849-857.
- Boussard, A. 1981. The Reactions of Roach (*Rutilus rutilus*) and Rudd (*Scardinius erythrophthalmus*) to Noises Produced by High Speed Boating. Pages 188–200 in Proceedings of 2nd British Freshwater Fisheries Conference, Southampton.
- Bracciali, C., Campobello, D., Giacoma, C., Sara, G. 2012. Effects of Nautical Traffic and Noise on Foraging Patterns of Mediterranean Damselfish (Chromis chromis).
- Bruintjes, R., and Radford, A. N. 2014. Chronic Playback of Boat Noise Does Not Impact Hatching Success or Posthatching Larval Growth and Survival in a Cichlid Fish. PeerJ 2, e594-e594.
- Bruintjes, R., Simpson, S.D., Harding, H., Bunce, T., Benson, T., Rossington, K., and Jones, D. 2016. The Impact of Experimental Impact Pile Driving on Oxygen Uptake in Black Seabream and Plaice. *Proc. Mtgs. Acoust.* 27, 010042.
- Bryan, M.D., and D.L. Scarnecchia. 1992. Species Richness, Composition, and Abundance of Fish Larvae Inhabiting Natural and Developed Shorelines of a Glacial lowa Lake. *Environmental Biology of Fishes* 35:329-341
- Byron, E.R., B.C. Allen, W. Wurtsbaugh and K. Kuzis. 1989. *Final Report: Littoral Structure and its Effects on the Fish Community of Lake Tahoe*. Institute of Ecology, Division of Environmental Studies, University of California, Davis, Davis, CA 95616.
- Caires A.M., Chandra, S., Hayford, B.L., Wittmann, M.E. 2013. Four Decades of Change: Dramatic Loss of Zoobenthos in an Oligotrophic Lake Exhibiting Gradual Eutrophication. *Freshwater Science* 32:692–705 DOI 10.1899/12-064.1.
- California Department of Fish and Game. 1965. Eldorado Taylor Creek Fish Spawn. Pg. 16. May.
- California Department of Transportation. 2015. *Technical Guidance for Assessment and Mitigation of the Hydroacoustic Effects of Pile Driving on Fish*. Sacramento, CA. November. Pp. 532.
- California Trout Inc. 2017. Mountain Whitefish *Prospium williamsoni* (Girad). Available: http://caltrout.org/wp-content/uploads/2017/05/mountain-whitefish-final.pdf. Accessed January 29, 2018.
- Caltrans. See California Department of Transportation.
- Caltrout. See California Trout Inc.
- Casper, B.M., M.B.Halvorsen, T.J. Carlson, A.N. Popper. 2017. Onset of Barotrauma Injuries Related to Number of Pile Driving Strike Exposures in Hybrid Striped Bass. *The Journal of the Acoustical Society of America* 141:4380-4387.
- CDFG. See California Department of Fish and Game.

Chandra, S., K.L.C. Ngai, M. Kamerath. 2009. Warm-water Non-native Fishes in Lake Tahoe. Carson City, NV.

- Dahl, P.H., C.A.F. de Jong, A.N. Popper. 2015. The Underwater Sound Field from Impact Pile Driving and Its Potential Effects on Marine Life. *Acoustics Today*. 11(2):18-25.
- Datta, S., L.L. McConnell, J.E. Baker, J. Lenoir, J.N. Seiber. 1998. Evidence for Atmospheric Transport and Deposition of Polychlorinated Biphyenyls to the Lake Tahoe Basin, California—Nevada. *Environ. Sci. Technol.* 32:1378-1385.
- Duffy-Anderson, J.T., and K.W. Able. 2001. An Assessment of the Feeding Success of Young-of-the-Year Winter Flounder (*Pseudopleuronectes americanus*) Near a Municipal Pier in the Hudson River Estuary. U.S.A. *Estuaries*. 24(3):430-440.
- Esch, G.W., J.W. Gibbons and J.E. Bourque. 1975. An Analysis of the Relationship Between Stress and Parasitism. *American Midland Naturalist* 93:339–353.
- Garrison, P.J., D.W. Marshall, L. Stremick-Thompson, P.L. Cicero, P.D. Dearlove. 2005. Effects of Pier Shading on Littoral Zone Habitat and Communities in Lakes Ripley and Rock, Jefferson County, Wisconsin. Wisconsin Department of Natural Resources, Jefferson County Lake and Water Conservation Department, and Lake Ripley Management District. PUB-SS-1006. March.
- Gevertz, A.K., A.J. Tucker, A.M. Bowling, C.E. Williamson, J.T. Oris. 2012. Differential Tolerance of Native and Nonnative Fish Exposed to Ultraviolet Radiation and Fluoranthene in Lake Tahoe (California/Nevada), USA. *Environ. Toxicol. Chem.* 31(5):1129-1135.
- Hawkins, A.D., and A.N Popper. 2016. A Sound Approach to Assessing the Impacts Oo Underwater Noise on Marine Fishes and Invertebrates. *ICES J. Marine Science*. doi:10.1093/icesjms/fsw205.
- Hazelton, P.D., and G.D. Grossman. 2009. The Effects of Turbidity and an Invasive Species on Foraging Success of Rosyside Dace (*Clinostomus funduloides*). *Freshwater Biology*. 54:1977-1989.
- Helfman, G. S. 1981. The Advantage to Fishes of Hovering in Shade. Copeia 1981(2):392-400
- Heyvaert, A.C., J.E. Reuter, D.G. Slotton and C.R. Goldman. 2000. Paleolimnological Reconstruction of Historic Atmospheric Lead and Mercury Deposition at Lake Tahoe, California-Nevada. *Environ. Sci. Tech.* 34:3588-3597.
- Heyvaert, Alan, John Reuter, Sudeep Chandra, Rick Susfalk, S. Geoffrey Schladow, Scott Hackley, Christine Ngai, et al. 2013. *Lake Tahoe Nearshore Evaluation and Monitoring Framework* (v10.e). Final Report prepared for the USDA Forest Service Pacific Southwest Research Station. Reno, NV: Desert Research Institute.
- Hooten, R.A. 2001. Facts and Issues Associated with Restricting Terminal Gear Types in the Management of Sustainable Steelhead Sport Fisheries in British Columbia. British Columbia. Ministry of Environment, Lands and Parks. Vancouver Island Region, Nanaimo, B.C.
- Hyötyläinen, T. and A. Oikari. 1999. Assessment of the Bioactivity of Creosotecontaminated Sediment by Liver Biotransformation System of Rainbow Trout. *Ecotoxicology and Environmental Safety* 44:253-258.
- Jacobson, S.M., and D.B. Boylan. 1973. Seawater Soluble Fraction of Kerosene: Effect on Chemotaxis in a Marine Snail, *Nassarius obsoletus*. *Nature*. 241:213-215.
- Jacobsen, L., H. Baktoft, N. Jebsen, K. Aarestrup, S. Berg, C. Skov. 2014. Effect of Boat Noise on Lake Fish Behavior. *J. Fish Biol.* 84:1768-1780.

Johnson, L.L., G.M. Ylitalo, C.A. Sloan, B.F. Anulacion, A.N. Kagley, M.R. Arkoosh, T.A. Lundrigan, K. Larson, M. Siipola and T.K. Collin. 2007. Persistent Organic Pollutants in Outmigrant Juvenile Chinook from the Lower Columbia Estuary, USA. Science of the Total Environment. 374:342-366.

- Kado, N.Y., Okamoto, R.A., Karim, J., Kuzmicky, P.A., 2000. Airborne Particle Emissions from 2- and 4-stroke Outboard Marine Engines: Polycyclic Aromatic Hydrocarbon and Bioassay Analyses. *Environmental Science and Technology* 34, 2714–2720.
- Kahler, T., M. Grassley, and D. Beauchamp. 2000. A Summary of the Effects of Bulkheads, Piers, and Other Artificial Structures and Shorezone Development on ESA-listed Salmonids in Lakes. Final Report for the City of Bellvue, WA.
- Kamerath, M., S Chandra, and B.C. Allen. 2008. Distribution and Impacts of Warm Water Invasive Fish in Lake Tahoe, USA. *Aquatic Invasions* 3(1):35–41.
- Killgore, K.J., L.E. Miranda, C.E. Murphy, D.M. Wolff, J.J. Hoover, T.M. Keevin, S.T. Maynard, M.A. Cornish. 2011. Fish Entrainment Rate through Towboat Propellers in the Upper Mississippi and Illinois Rivers. *Transactions of the American Fisheries Society*. 140(3): 570-578.
- Kramer-Wilt. 2008. *Corbicula fluminea* (O. F. Müller, 1774) Asian Clam. Seattle, WA. Available: http://depts.washington.edu/oldenlab/wordpress/wp-content/uploads/2013/02/Corbicula-fluminea_Kramer-Wilt.pdf. Accessed February 1, 2018.
- Lange, M. 1999. Abundance and Diversity of Fish in Relation to Littoral and Shoreline Features. Thesis. The University of Guelph.
- Laycock, N. L. C., K. Schirmer, N. C. Bols, and J. G. Sivak. 2000. Optical Properties of Rainbow Trout Lenses after In Vitro Exposure to Polycyclic Aromatic Hydrocarbons in the Presence or Absence of Ultraviolet Radiation. *Exp. Eye Res.* 70:205-214.
- Lemmers, C. and M. Santora. 2013. Revised Basin-wide Native Non-game Fish Assessment 2011 Annual Report February 21, 2013. USDA Forest Service, Lake Tahoe Basin Management Unit. 32p.
- Lico, M.S. 2004. Gasoline-related organics in Lake Tahoe Before and After Prohibition of Carbureted Two-Stroke Engines. *Lake and Reservoir Management*. 20(2):164-174.
- Madej, M.A., M. Wilzbach, K. Cummins, C. Ellis, and S. Hadden. 2004. The Significance of Suspended Organic Sediments to Turbidity, Sediment Flux and Fish-Feeding Behavior. USDA Forest Service Gen. Tech. Rep. PSW-GTR-194.
- Mastran, T., A. Dietrich, D. Gallagher, and T. Grizzard. 1994. Distribution of Polyaromatic Hydrocarbons in the Water Column and Sediments of a Drinking Water Reservoir with Respect to Boating Activity. *Wat. Res.* 28:2353-2366.
- Meador, J.P., E. Casillas, C.A. Sloan, U. Varanasi. 1995. Comparative Bioaccumulation of Polycyclic Aromatic Hydrocarbons from Sediment by Two Infaunal Invertebrates. *Mar. Ecol. Prog. Ser.* 123:107-124.
- Meador, J.P., F.C. Sommers, G.M. Ylitalo, and C.A. Sloan. 2006. Altered Growth and Related Physiological Responses in Juvenile Chinook salmon (*Oncorhynchus tshawytscha*) from dietary exposure to Polycyclic Aromoatic Hydrocarbons (PAHs). *Canadian Journal of Fisheries and Aquatic Sciences* 63:2364-2376.
- Metz, J., M. Herold, J.S. Rosmos. 2006. *Mapping Fish Habitats in Lake Tahoe for Planning and Management*. Donald Bren School of Environmental Science and Management, University of California- Santa Barbara, Santa Barbara, CA. 17 pp.

Miller, G.C., C. Hoonhout, E. Sufka, S. Carroll, V. Edirveerasingam, B. Allen, J. Reuter, J. Oris, M.S. Lico. 2003. Environmental Assessment of the Impacts of Polycyclic Aromatic Hydrocarbons (PAH) in Lake Tahoe and Donner Lake. Final Report to the California State Water Resources Control Board.

- Miranda, L.E., and K.J. Killgore. 2013. Entrainment of Shovelnose Sturgeon by Towboat Navigation in the Upper Mississippi River. USGS Staff -- Published Research. Paper 737. Available: http://digitalcommons.unl.edu/usgsstaffpub/737.
- Moles, A., and G.D. Marty. 2005. Physiological Changes in Prickly Sculpin (*Cottus asper*) Inhabiting a Lake Used by Jet-Propelled Watercraft. *Bulletin of Environmental and Contaminant Toxicology* 74:1151-1158.
- Moyle, P.B. 2002. Inland Fishes of California. Berkeley, CA: University of California Press.
- Muoneke, M.I., and W.M. Childress. 1994. Hooking Mortality: a Review for Recreational Fisheries. *Reviews in Fisheries Science* 2(2):123-156.
- Munsch, S.H., J.R. Cordell, J.D. Toft and E.E. Morgan. 2014. Effects of Seawalls and Piers on Fish Assemblages and Juvenile Salmon Feeding Behavior. *North American Journal of Fisheries Management* 34:814–827.
- National Marine Fisheries Service. 2010. NMFS Underwater Noise Thresholds to Fish Exposed to Elevated Levels of Underwater Sounds Produced During Pile Driving. Available: http://www.wsdot.wa.gov/NR/rdonlyres/1C4DD9F8-681F-49DC-ACAFABD307DAEAD2/0/BA_NMFSpileDrivCalcs.xlsm.
- NDW. See Nevada Department of Wildlife.
- Nevada Department of Wildlife. 2014. Third and Incline Creek Annual Progress Report. F-20-50.
- ———. 2016. Lake Tahoe Rainbow Trout Study Western Region. F-20-52.
- Nedelec, S.L., S.C. Mills, D. Lecchini, B. Nedelec, S.D. Simpson, and A.N. Radford. 2016. Repeated Exposure to Noise Increase Tolerance in a Coral Reef Fish. 216:428-436.
- Ngai, C.K.L., S. Chandra, J. Sullivan, J. Umek, B. Chaon, P. Zander, H, Rudolph, et al. 2010. *NICHES:*Nearshore Indicators for Clarity, Habitat and Ecological Sustainability Development of Nearshore

 Fish Indicators for Lake Tahoe. Reno, NV: University of Nevada Reno/Miami University.
- Ngai, C.K.L., B.J. Shuter, D.A. Jackson, and S. Chandra. 2013. Projecting Impacts of Climate Change on Surface Temperatures of a Large Subalpine Lake: Lake Tahoe, USA. *Climate Change* 118:841-855.
- NMFS. See National Marine Fisheries Service.
- O'Neil-Dunne, J., J. S. Romsos, and D. Saah. 2016. "Use of Remotely Sensed Imagery to Map and Quantify the Extent and Distribution of Lake Tahoe's Nearshore Substrates and Fish Habitats." A Report to the Tahoe Regional Planning Agency in Partial Completion of Work Order #2 of Contract #16C00011. Pleasanton, CA: Spatial Informatics Group, LLC.
- Osborne, R.H., M.C. Edelman, J.M. Gaynor, and J.M. Waldron. 1985. Sedimentology of the Littoral Zone in Lake Tahoe, California-Nevada. Department of Geological Sciences, University of Southern California.
- Popper, A.N. and M.C. Hastings. 2009. The Effects of Human Generated Sound on Fish. *Integrative Zoology* 4:43–52.

Pucylowski, T.M. 2013. The Behavioral Effects of Boat Noise on Fish Population in Oneida Lake, NY. SUNY College of Environmental Sciences and Forestry Honors Thesis. Paper 26.

- Purser J., and A.N. Radford. 2011. Acoustic Noise Induces Attention Shifts and Reduces Foraging Performance in Three-Spined Sticklebacks (*Gasterosteus aculeatus*). *PLoS ONE* 6(2):e17478. doi: 10.1371/journal.pone.0017478.
- Reardon, K.E., Moreno-Casa, P.A., Bombardelli, F.A., Schladow, S.G. 2016. Seasonal Nearshore Sediment Resuspension and Water Clarity at Lake Tahoe. *Lake and Reservoir Management* 32(2):132-145.
- Reuter, J.E., and W.W. Miller. 1999. Chapter Four Aquatic Resources, Water Quality, and Limnology of Lake Tahoe and its Upland Watershed. *Lake Tahoe Watershed Assessment*. D.D. Murhy and C.M Knopp, editors.
- Rondorf, D. W., G. A. Gray, and R. B. Fairley. 1990. Feeding Ecology of the Subyearling Chinook Salmon in Riverine and Reservoir Habitats of the Columbia River. *Transactions of the American Fisheries Society* 119:16-24.
- Rowe, T.G., R.Whitney, and M. Fiore-Wagner. 2009. 2009 Monitoring Results for the Lake Tahoe Shorezone Water Quality Monitoring Program.
- Rudolph, A. R. Yanez, L. Troncoso, and R. Gonzalez. 2002. Stimulation of Enzymatic Defense Mechanisms and Appearance of Liver Damage in Juvenile Trout (*Oncorhynchus mykiss*) Exposed to Water-Accommodated Trace Petroleum Residues. *Bull. Env. Cont. Tox.* 68:644-651.
- Sabet, S.S., K. Wesdorp, J. Campbell, P. Snelderwaard, H. Slabbekoorn. 2016. Behavioural Responses to Sound Exposure in Captivity by Two Fish Species with Different Hearing Ability. *Animal Behavior* 116:1-11.
- Scholik, A. R. and H. Y. Yan. 2002. Effect of boat engine noise on the auditory sensitivity of the Fathead Minnow, *Pimephales promelas*. *Env. Biol. Fish.* 63:203-209.
- Sigler, J. W., T. C. Bjornn, and F. H. Everest. 1984. Effects of Chronic Turbidity on Density and Growth of Steelheads and Coho Salmon. *Transactions of the American Fisheries Society* 113:142–150.
- Simpson, S.D., A.N. Radford, S.L. Nedelec, M.C.O. Ferrari, D.P. Chivers, M.I. McCormick, M.G. Meekan. 2016. Anthropogenic Noise Increases Fish Mortality by Predation. *Nature Communications* 7:10544 DOI: 10.1038/ncomms10544
- Sites and Reclamation. See Sites Project Authority and U.S. Bureau of Reclamation.
- Sites Project Authority and U.S. Bureau of Reclamation. 2017. Sites Reservoir Project. Draft Environmental Impact Report/Draft Environmental Impact Statement. State Clearinghouse No. 2001112009. Chapter 12. Aquatic Biological Resources.
- Snieszko, S.F. 1974. The Effects of Environmental Stress on Outbreaks of Infectious Diseases of Fishes. Journal of Fish Biology 6(2):197–208.
- Sobocinski, K.L., J.R. Cordell, C.A. Simenstad. 2010. Effects of Shoreline Modifications on Supratidal Macroinvertebrate Fauna on Puget Sound, Washington Beaches. *Coastal and Estuarine Research Federation* 33:699-711.
- Sousa, R., Antunes, C., Guilhermino, L. 2008. Ecology of the Invasive Asian Clam *Corbicula Fluminea* (Müller, 1774) in Aquatic Ecosytems: An Overview. *Ann.Limnol.-Int.J. Lim.* 44(2):85-94.

- TERC. See University of California, Davis Tahoe Environmental Research Center.
- Titus, R.G. and C.D. Vanicek. 1988. Comparative Hooking Mortality of Lure-Caught Lahontan Cutthroat Trout at Heenan Lake, California. *Calif. Fish and Game* 74(4):218-225.
- Tjarnlund, U., G. Ericson, E. Lindesjoo, I. Petterson and L. Balk. 1995. Investigation of the Biological Effects of 2-cycle Outboard Engines' Exhaust on Fish. *Marine Environmental Research* 39 (1–4):313–316.
- Tjarnlund, U., G. Ericson, E. Lindesjoo, I. Petterson, G. Akerman and L. Balk. 1996. Further Studies of the Effects of Exhaust from Two-stroke Outboard Motors on Fish. *Marine Environmental Research* 42 (1–4):267–271.
- Tahoe Regional Planning Agency. 1996. Draft 1996 Evaluation Report: Environmental Carrying Capacities and the Regional Plan Package for the Lake Tahoe Basin. Tahoe Regional Planning Agency, Stateline, NV.
- ———. 2004 (July). Lake Tahoe Shorezone Ordinance Amendments Draft ElS. Chapter 4, Fisheries, and Chapter 5, Water Quality. Stateline, NV.
- ——. 2014. Lake Tahoe Region Aquatic Invasive Species Management Plan, California Nevada. 35 pp. + Appendices.
- ——. 2016a. 2015 Threshold Evaluation Report. Chapter 7 Fisheries. Tahoe Regional Planning Agency, Stateline, NV.
- ——. 2016b. 2015 Boat Records Collected During Aquatic Invasive Species Inspections. Provided by Kenneth Kasman, Research & Analysis Division Manager of the Tahoe Regional Planning Agency.
- Tucker, A.J., and C.E. Williamson. 2014. The Invasion Window for Warmwater Fish in Clearwater Lakes: The Role of Ultraviolet Radiation and Temperature. *Diversity Distrib*. 20:181-182.
- UC Davis. See University of California, Davis.
- University of California, Davis. 2017. California Fish Species-Paiute Sculpin. Available: http://calfish.ucdavis.edu/species/?ds=241&uid=63. Accessed January 21, 2018.
- ———. 2018. Lahontan Redside. Available: http://calfish.ucdavis.edu/species/?uid=44&ds=241. Accessed January 21, 2018.
- University of California, Davis Tahoe Environmental Research Center. 2015 (December). Mysis Shrimp. Available: http://terc.ucdavis.edu/research/ais/mysis-shrimp.html. Accessed May 3, 2018.
- ———. 2017. Tahoe: State of the Lake Report 2017.
- USACE. See U.S. Army Corps of Engineers.
- U.S. Army Corps of Engineers. 2004. *UMR-IWW System Navigation Feasibility Study*, APPENDIX ENV-J BOAT TRAFFIC Environmental Impact Appendix. September 2004.
- ———. 2009. Lake Tahoe Region Aquatic Invasive Species Management Plan, California Nevada.
- U.S. Fish and Wildlife Service. 2014. Lahontan Cutthroat Trout (*Oncorhynchus clarkia henshawi*). Available: https://www.fws.gov/nevada/protected_species/fish/species/lct.html. Accessed January 21, 2018.

U.S. Forest Service. 2017. Warm Water Fish. Lake Tahoe Basin Mgt. Unit. Available: https://www.fs.usda.gov/detail/ltbmu/home/?cid=stelprdb5311259. Accessed February 1, 2018.

- USFS. See United States Forest Service.
- USFWS. See United States Fish and Wildlife Service.
- Vander Zanden, M.J., S. Chandra, B.C. Allen, J.E. Reuter, and C.R. Goldman. 2003. Historical Food Web Structure and Restoration of Native Aquatic Communities in the Lake Tahoe (California-Nevada) Basin. *Ecosystems* 6(3):274-288.
- van Metre, P.C., Mahler, B.J., and Furlong, E.T. 2000. Urban Sprawl Leaves its PAH signature. *Environmental Science and Technology* 34:4064–4070.
- Vinyard, G.I., and A.C. Yuan. 1996. Effects of Turbidity on Feeding Rates of Lahontan Cutthroat Trout (Oncorhynchus Clarki Henshawi) and Lahontan Redside Shiner (Richardsonius Egregius). Great Basin Naturalist 56(2):157-161.
- Waters, T.F. 1995. Sediment in Streams: Sources, Biological Effects and Control. American Fisheries Society, Bethesda, Md. 251p
- Whitfield, A.K. and A. Becker. 2014. Impacts of Recreational Motorboats on Fishes: A Review. *Marine Pollution Bulletin* 83(1):24-31.
- Wilkie, M.P., K. Davidson, M.A. Brobbel, J.D. Kiefer, R.K. Booth, A.T. Bielak and B.L.Tufts. 1996. Physiology and Survival of Wild Atlantic Salmon Following Angling in Warm Summer Waters. *Transactions of the American Fisheries Society* 125:572-580.
- Wittman, M.E., S. Chandra, S.G. Schladow, J.E. Reuter, M. Denton, A. Forrest, T. Mathis. and J. Baguley. 2013. Natural and Human Limitations to Asian Clam Distribution and Recolonization Factors that Impact the Management and Control in Lake Tahoe (P057). A report submitted to the Pacific Southwest Research Station, U.S. Forest Service. June 30, 2013.
- Wittmann, M.E., B.E. Kendall, C.L. Jerde, L.W.J. Anderson. 2015. Estimating Relative Risk of within Lake Aquatic Plant Invasion Using Combined Measures of Recreational Boater Movement and Habitat Suitability. PeerJ 3:e845; DOI 10.7717/peerj.845.
- Wittmann, M. E., and S. Chandra. 2015. *Implementation Plan for the Control of Aquatic Invasive Species within Lake Tahoe*. Reno, NV: Lake Tahoe AIS Coordination Committee.
- Wolter, C. and R. Arlinghaus. 2003. Navigational Impacts on Freshwater Fish Assemblages: The Ecological Relevance of Swimming Performance. *Res. Fish. Biol. and Fisheries* 13:63-89.
- Wright, S. 1972. A Review of the Subject of Hooking Mortalities in Pacific Salmon (Oncorhynchus). *Pacific Marine Fisheries Commission Annual Report* 23:47–65.
- Zabaglo, Dennis. Aquatic Resources Program Manager, Tahoe Regional Planning Agency. January 25, 2018—meeting with Adam Lewandowski and Kelley Kelso of Ascent Environmental regarding the AIS Lake Tahoe Inspection Program.
- Zarfl, C., E. Fries, F. Galagani, G. Gerdts. 2011. Microplastics in Oceans. *Marine Pollution Bulletin* 62:1589-1591.

Chapter 6, "Hydrology and Water Quality"

Alexander, M. T., and R. C. Wigart. 2013. Effect of motorized watercraft on summer nearshore turbidity at Lake Tahoe, California–Nevada. *Lake and Reservoir Management* 29(4):247–256.

- Asplund, T.R. 1996. Impacts of Motor Boats on Water Quality in Wisconsin Lakes. Wisconsin Department of Natural Resources PUBL-RS-920-96. Monona, WI.
- Balloffet, A., and L. Quinn. 2004. The Relationship between Boating Activity on Lake Tahoe and Contamination from Polycyclic Aromatic Hydrocarbons (PAH). Report prepared by ENTRIX for Tahoe Regional Planning Agency. Stateline, NV.
- Beachler, M., and D. F. Hill. 2003. Stirring up trouble? Resuspension of bottom sediments by recreational watercraft. *Lake and Reservoir Management* 19(1):15–25.
- California Air Resources Board.2017. *California Emissions Projection Analysis Model: 2016 SIP Standard Emission Tool, Emission Projections by Summary Category, Base Year: 2012.* Available: https://www.arb.ca.gov/app/emsinv/fcemssumcat/fcemssumcat2016.php. Accessed January 25, 2018. Web page last updated February 15, 2017.
- California EPA. See California Environmental Protection Agency.
- California Environmental Protection Agency. 2014. Maximum contaminant levels and regulatory dates for drinking water: US EPA vs California. Available:

 https://www.waterboards.ca.gov/drinking_water/certlic/drinkingwater/Chemicalcontaminants.shtml
 . Accessed 27 January 2018.
- CARB. See California Air Resources Board.
- EPA. See U.S. Environmental Protection Agency.
- Gertler, A.W., A. Bytnerowicz, T.A. Cahill, M. Arbaugh, S. Cliff, J. Kahyaoglu-Koracin, L. Tarnay, R. Alonso, and W. Fraczek. 2006. Local air pollutants threaten Lake Tahoe's clarity. *California Agriculture* 60(2):53–58.
- Gucinski, H. 1982. Sediment suspension and resuspension from small-craft induced turbulence. U.S. Environmental Protection Agency Chesapeake Bay Program, Annapolis MD. 61 pp. (EPA 600/3-82-084)
- Hallock, D.D., and C.M. Falter. 1987. Powerboat engine discharges as a nutrient source in high-use lakes. Lake and Reservoir Management 3(1):172–181.
- Hare, C.T., and K.J. Springer. 1973. Exhaust Emissions from Uncontrolled Vehicles and Related Equipment Using Internal Combustion Engines, Part 2: Outboard Motors. U.S. EPA Contract EHS 70-108. PB-220 399 National Technical Information Service. Springfield, VA.
- Heyvaert, A.C., B. Fitzgerald, C. Morton, K. McGwire, and R. Susfalk. 2016. *Pilot Implementation of the Lake Tahoe Nearshore Monitoring Framework for Clarity Metrics*. Final Report prepared for Nevada Division of State Lands.
- Heyvaert, A.C., J.E. Reuter, S. Chandra, R.B. Susfalk, S.G. Schaldow, and S.H. Hackley. 2013. *Lake Tahoe Nearshore Evaluation and Monitoring Framework. Final Report*. Prepared for U.S. Forest Service, Pacific Southwest Research Station.
- Hoverson, D., and P. McGinley. 2007. Waves, Wind, Watercraft, and Water Clarity: A Study of Sediment Resuspension in Clark Lake. Center for Watershed Science and Education, University of Wisconsin. Stevens Point, WI.

Irwin, R.J., M. Van Mouwerik, L. Stevens, M.D. Seese, and W. Basham. 1997. *Environmental Contaminants Encyclopedia: Entry for BTEX and BTEX Compounds*. National Park Service, Water Resources Division. Fort Collins, Colorado.

- Lahontan Regional Water Quality Control Board. 2016. Water Quality Control Plan for the Lahontan Region.
 Prepared by the State of California, Regional Water Quality Control Board, Lahontan Region.
 Amendments effective August 15, 2005 through January 14, 2016. South Lake Tahoe, CA and Victorville, CA. Available:
 http://www.waterboards.ca.gov/rwqcb6/water_issues/programs/basin_plan/references.shtml.
- Lahontan RWQCB. See Lahontan Regional Water Quality Control Board.
- Lahontan RWQCB and NDEP. See Lahontan Regional Water Quality Control Board and Nevada Division of Environmental Protection.
- Lahontan Regional Water Quality Control Board and Nevada Division of Environmental Protection. 2010 (November). Final Lake Tahoe Total Maximum Daily Load. South Lake Tahoe, CA and Carson City, NV.
- Lahontan Regional Water Quality Control Board and Nevada Division of Environmental Protection. 2017.

 Lake Tahoe TMDL Program. 2017 Performance Report. South Lake Tahoe, CA and Carson City, NV.
- Lico, M. 2004. Gasoline-related E in Lake Tahoe before and after prohibition of carbureted two-stroke engines. *Lake and Reservoir Management* 20(2):164–174.
- Miller, G., C. Hoonhout, E. Sufka, S. Carrol, V. Edivirisingham, B. Allen, J. T. Oris, and M. S. Lico. 2003. Environmental Assessment of the Impacts of PAH in Lake Tahoe and Donner Lake. Lahontan Regional Water Quality Control Board. Sacramento, CA.
- Moory, R. 2012 (January 20). Letter memorandum to Nanette Hansel of Ascent Environmental. Stateline, NV.
- Reardon KE, Moreno-Casas PA, Bombardelli FA, Schladow SG. 2016. Seasonal nearshore sediment resuspension and water clarity at Lake Tahoe. *Lake and Reservoir Management* 32:132–145.
- Rowe, T. 2012. Monitoring gasoline and gasoline-derived compounds in Lake Tahoe California and Nevada. Tahoe Science Conference: Environmental Restoration in a Changing Environment, May 22-24, 2012. Tahoe Science Consortium.
- Rowe, T., R. Whitney, and M. Fiore-Wagner. 2009. 2009 monitoring results for the Lake Tahoe Shorezone Water Quality Monitoring Program. Stateline, NV.
- Rowe, T. 2012. Results of monitoring for gasoline and gasoline-derived compounds in Lake Tahoe, 2009-2011. Presentation at the Nevada Water Science Center. Carson City, NV.
- Susfalk, R., B. Fitzgerald, and T. Mihevc. 2010. Linking On-Shore & Near-Shore Processes: Near-Shore Water Quality Monitoring Buoy at Lake Tahoe. Conference Poster. 5th Biennial Lake Tahoe Basin Science Conference March 16 & 17, 2010.
- Swift, T.J., J. Perez-Losada, S.G. Schladow, J.E. Reuter, A.D. Jassby, and C.R. Goldman. 2006. "Water Quality Modeling in Lake Tahoe: linking suspended matter characteristics to Secchi depth." *Aquatic Sciences* 68:1-15.
- Tahoe Environmental Research Center. 2011. State of the Lake Report. Davis, CA.
- -----. 2015. State of the Lake Report. Davis, CA.

———. 2017. State of the Lake Report. Davis, CA.
Tahoe Regional Planning Agency, 2004, Lake Tahoe Shorezone O

- Tahoe Regional Planning Agency. 2004. *Lake Tahoe Shorezone Ordinance Amendments Draft ElS*. Appendix H: Soil Conservation/Littoral Processes/SEZ.
- ——. 2012a. Regional Plan (Adopted December 12, 2012). Stateline, NV.
- ——. 2012b. Code of Ordinances. Stateline, NV.
- ——. 2014. Best Management Practices Handbook. Stateline, NV
- ——. 2016 (December). 2015 Threshold Evaluation Report. Stateline, NV.
- Taylor, K. 2002. *Investigation of Near Shore Turbidity at Lake Tahoe*. University and Community College System of Nevada; Desert Research Institute.
- Taylor, K., R. Susfalk, M. Shanafield, and G. Schladow. 2004. *Near-shore Clarity at Lake Tahoe: Status and Causes of Reduction*. Report prepared for LRWQCB, the Nevada Division of State Lands, and TRPA. DHS Publication No. 41193.
- TERC. See Tahoe Environmental Research Center.
- TRPA. See Tahoe Regional Planning Agency.
- USACE. See U.S. Army Corps of Engineers.
- U.S. Army Corps of Engineers. 1993. Boating Impact Study, Fox River, Chain O'Lakes: Environmental Impact Statement, Volume 1. Available: https://books.google.com/books?id=seE0AQAAMAAJ. Accessed 31 January 2018.
- U.S. Environmental Protection Agency. 2013. Methy Tertiary Butyl-Ether. Available: https://archive.epa.gov/mtbe/web/html/gas.html. Accessed 27 January 2018.
- Yousef, Y. A. 1974. Assessing Effects on Water Quality by Boating Activity. National Research Institute, U.S. Environmental Protection Agency. Cincinnati, OH. Available: https://books.google.com/books?id=nmwYAQAAIAAJ. Accessed 24 January 2018.

Chapter 7, "Soil Conservation"

- Adams, K. and T. Minor. 2001. *Historic Shoreline Change at Lake Tahoe from 1938 to 1998: Implications for Water Clarity*. DRI, University and Community College System of Nevada.
- Adams, K.D. and Minor, T.B., 2002. Historic shoreline change at Lake Tahoe from 1938 to 1998 and its impact on sediment and nutrient loading. *Journal of Coastal Research*, 18 (4), 637-651. West Palm Beach (Florida), ISSN 0749-0208.
- Adams, K., T. Minor and A. Panorska. 2004. Shorezone Erosion at Lake Tahoe: Historical Aspects, Processes, and Stochastic Modeling: Final Report for the U. S. Bureau and Reclamation and Tahoe Regional Planning Agency. DRI.
- Bailey, Robert G. 1974. Land-Capability Classification of the Lake Tahoe Basin, California-Nevada. South Lake Tahoe, CA.
- Brothers, DS, Kent GM, Driscoll NW, Smith SB, Karlin R, Dingler JA, Harding AJ, Seitz GG, Babcock JM. 2009. New Constraints on Deformation, Slip Rate, and Timing of the Most Recent Earthquake on the West

- Tahoe-Dollar Point Fault, Lake Tahoe Basin, California. *Bulletin of the Seismological Society of America*, 99:499-519.
- California Geological Survey. 2008. Guidelines for Evaluating and Mitigating Seismic Hazards in California. (Special Publication 117A).
- CGS. See California Geologic Survey.
- Dingler, J., Kent, G., Driscoll, N., Babcock, J., Harding, A., Seitz, G., Karlin, B., and Goldman, C., 2009, A high-resolution seismic CHIRP investigation of active normal faulting across Lake Tahoe Basin, California-Nevada: *Geological Society of America Bulletin*, v. 121, no. 7-8, p. 1089-1107
- Ichinose, G.E., J.G. Anderson, K. Satake, R.A. Schweickert, and M.M. Lahren. 2000 (April 15). The potential hazard from tsunami and seiche waves generated by large earthquakes within Lake Tahoe, California-Nevada. *Geophysical Research Letters* Vol. 27, No. 8, 1203-1206.
- Moore, J.G., R.A. Schweickert, J.E. Robinson, M.M. Lahren, and C.A. Kitts. 2006 (November 1). Tsunamigenerated boulder ridges in Lake Tahoe, California-Nevada. *Geology* Vol. 34 No. 11, 965-968.
- Natural Resources Conservation Service. 2018. *Web Soil Survey*. Available: https://websoilsurvey.sc.egov.usda.gov/. Accessed January 18, 2018.
- NRCS. See Natural Resources Conservation Service.
- Orme, A.R. 1971. The Shore-Zone System for Lake Tahoe. TRPA, Zephyr Cove, NV.
- ———. 1972. Toward a Shorezone Plan for Lake Tahoe. Department of Geography, UCLA.
- Osborne, R.H., M.C. Edelman, J.M. Gaynor, and J.M. Waldron. 1985. Sedimentology of the Littoral Zone in Lake Tahoe, California-Nevada. Department of Geological Sciences, University of Southern California.
- Roby, K., O'Neil-Dunne, J., Romsos, S., Loftis, W., MacFaden, S., Saah, D., 2015. A Review of Stream Environment Zone Definitions, Field Delineation Criteria and Indicators, Classification Systems, and Mapping Collaborative Recommendations for Stream Environment Zone Program Updates. Spatial Informatics Group, LLC, Pleasanton, CA.
- Saucedo, G.J., 2005. Geologic map of the Lake Tahoe basin, California and Nevada, 1:100,000 scale: California Geological Survey, Regional Geologic Map No. 4, scale 1:100000. Available: http://www.quake.ca.gov/gmaps/RGM/tahoe/tahoe.html Accessed March 26, 2014.
- Tahoe Regional Planning Agency. 2004 (July). Lake Tahoe Shorezone Ordinance Amendments Draft ElS. Stateline, NV.
- ——. 2016 (December). Final 2015 Threshold Evaluation. Stateline, NV 89449.
- TRPA. See Tahoe Regional Planning Agency.

Chapter 8, "Recreation"

- California Tahoe Conservancy. 2018. Recreation & Public Access. Available: http://tahoe.ca.gov/recreation-public-access/. Accessed January 8, 2018.
- Conservancy. See California Tahoe Conservancy.
- Lake Tahoe Water Trail. 2018. Lake Tahoe Water Trail Website. Available: http://laketahoewatertrail.org/. Accessed February 5, 2018.

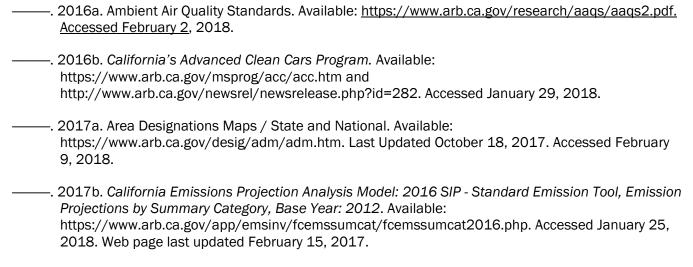
Tahoe Regional Planning Agency. 2012 (December). Lake Tahoe Regional Plan.
——. 2014. Inventory of Boat Rental Concessions.
——. 2015. TRPA GIS.
——. 2016a (December). 2015 Threshold Evaluation.
——. 2016b. Email from Mitch Koch, TRPA, to Adam Lewandowski, Ascent Environmental, on October 16, 2016 summarizing boat registration and AIS inspection data.
——. 2016c. 2015 Boat Records Collected During Aquatic Invasive Species Inspections. Provided by Kenneth Kasman, Research & Analysis Division Manager of the Tahoe Regional Planning Agency.
——. 2017a (April). Linking Tahoe: Regional Transportation Plan and Sustainable Communities Strategy, Horizon Year 2017–2040.
——. 2017b. Inventory of Boat Rental Concessions.
TRPA. See Tahoe Regional Planning Agency.
U.S. Forest Service. 2018. Where to Fish? Available: https://www.fs.usda.gov/detail/ltbmu/recreation/?cid=stelprdb5137041. Accessed February 7, 2018.
Reclamation. See U.S. Bureau of Reclamation.
U.S. Bureau of Reclamation. 2011. Water and Land Recreation Opportunity Spectrum (WALROS), Users Handbook, second edition. Available: https://www.usbr.gov/recreation/publications/WALROS_Handbook_2011.pdf.
USFS. See U.S. Forest Service.
Chapter 9, "Scenic Resources" California Department of Transportation. 2011 (September). State Scenic Highway Index. Available: http://www.dot.ca.gov/hq/LandArch/scenic_highways/index.htm . Last updated September 7, 2011. Accessed February 14, 2018. Iverson, W.D., Sheppard, S.R.J., Strain, R.A., 1993. Managing Regional Scenic Quality in the Lake Tahoe Basin. Landscape Journal 12, 23–39.
Caltrans. See California Department of Transportation.
Tahoe Regional Planning Agency. 1982. Lake Tahoe Basin Scenic Resource Inventory.
——. 2004. TRPA Design Review Guidelines, Appendix H, Visual Assessment Tool for the Review of Projects Located within the Shoreland. Available: http://www.trpa.org/wp-content/uploads/DRG.pdf
——. 2010a. Restoration in Progress. Environmental Improvement Program Update, Planning Horizon Through 2018. Available at: www.trpa.org/wp-content/uploads/EIP_Report_Update.pdf .
——. 2010b. Status and Trend Monitoring Plan for Scenic Resources in the Lake Tahoe Basin.
——. 2011. Criteria for Screening Shorezone Applications for Acceptance and Processing. Available: http://www.trpa.org/wp-content/uploads/Screening Criteria.pdf.

Ascent Environmental	References and Persons Consulted
——. 2012 (December). Regional Plan. Available at: http://ww Regional-Plan_20160614_Clean.pdf. Accessed February	
——. 2016. 2015 Threshold Evaluation Report, Chapter 9, Schttp://www.trpa.org/wp-content/uploads/15 Ch9 Scen	
———. 2017a. Memo to Joint Fact Finding Committee. Shoreline Approach. Available: http://shorelineplan.org/wp-conten-Approach-Scenic Final.pdf .	•
——. 2017b. In-house Scenic Assessment training. Sample pr	oject and interim system results.
——. 2017c. Meeting Materials: Personal Watercraft. Available content/uploads/2017/08/Meeting-Materials-Personal-	
TRPA. See Tahoe Regional Planning Agency.	
TRPA and California State Parks. 2018a. Kings Beach State Red Rebuild Project Draft Environmental Impact Report and Section.	
TRPA and California State Parks. 2018b. Kings Beach Boat Ram	p Baseline Visual Magnitude Drawings.
U.S. Forest Service. 1995. Landscape Aesthetics: A Handbook for Handbook number 701. Available: https://www.fs.fed.us/cdt/carrying_capacity/landscape	, ,
U.S. Geological Survey. 2005 (May 20). Lake Tahoe Case Study. Nevada Ecosystem Project, 217-276. U.S. Geological Su Version 1.0. Available: http://pubs.usgs.gov/dds/dds-43	rvey Digital Data Series DDS-43. Digital
——. 2008. USGS website: Facts about Lake Tahoe. Available: February 14, 2018.	http://tahoe.usgs.gov/facts.html. Accessed
USGS. See U.S. Geological Survey.	

Chapter 10, "Air Quality"

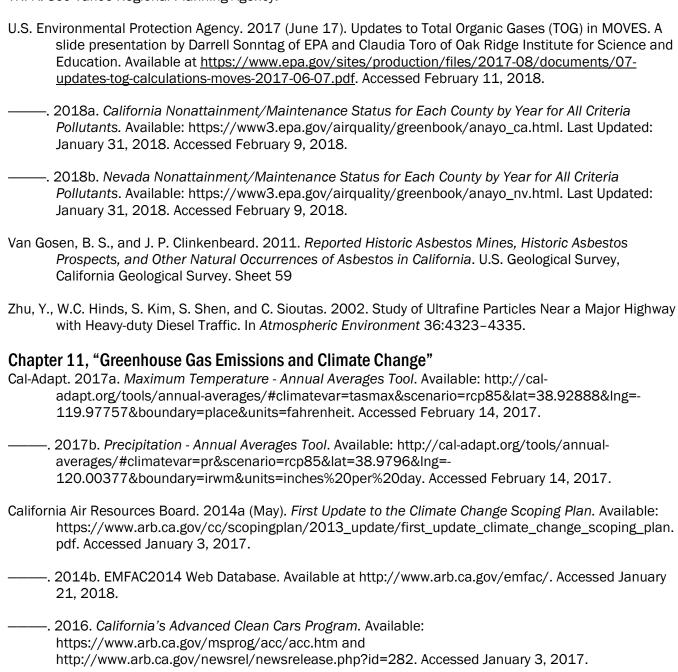
BAAQMD. See Bay Area Air Quality Management District.

- Bay Area Air Quality Management District. 2012 (May). Recommended Methods for Screening and Modeling Local Risks and Hazards, Version 3.0. San Francisco, CA. Available at http://www.baaqmd.gov/~/media/files/planning-and-research/cega/risk-modeling-approach-may-2012.pdf?la=en. Accessed February 11, 2018.
- Breathe California. 2008. Removal Rates of Particulate Matter onto Vegetation as a Function of Particle Size. Available: http://cityofdavis.org/home/showdocument?id=4161 www.sacbreathe.org/Local%20Studies/Vegetation%20Study.pdf. Accessed February 11, 2018.
- California Air Resources Board. 2004. 2004 Revision to the California State Implementation Plan for Carbon Monoxide-Maintenance Plan (July 2004). Available: http://www.arb.ca.gov/planning/sip/co/final 2004 co plan update.pdf. Accessed February 29, 2018.
- -. 2015. EMFAC2014 Web Database. Available at http://www.arb.ca.gov/emfac/. Accessed January 21, 2018.



- CARB. See California Air Resources Board.
- Chou, D. Air Quality and Transportation Planning Activities, Motor Vehicle Off Road Division Planning & Monitoring Section. California Air Resources Board, El Monte, CA. January 25, 2018—phone conversation with Austin Kerr of Ascent Environmental regarding the emissions inventory and projections for recreational boats in the Lake Tahoe Air Basin.
- Churchill, R. K., and R. L. Hill. 2000 (August). A General Location Guide for Ultramafic Rocks in California Areas More Likely to Contain Naturally Occurring Asbestos. CA Department of Conservation, Open-File Report 2000-19. Available: http://ftp.consrv.ca.gov/pub/dmg/pubs/ofr/ofr_2000-019.pdf. Accessed February 9, 2018.
- EPA. See U.S. Environmental Protection Agency.
- Fuller, M., B. Song, D. Eisinger, and D. Niemeir. 2009 (July 14). *Practical Mitigation Measures for Diesel Particulate Matter: Near-Road Vegetative Barriers*. Available: http://www.dot.ca.gov/hq/env/air/research/ucd_aqp/Documents/Mitigation-Measures-Package-Report-5-Micah-v3.pdf. Accessed February 11, 2018.
- Higgins, C., and J. Clinkenbeard. 2006. Relative Likelihood for the Presence of Naturally Occurring Asbestos in Placer County, California. California Department of Conservation Special Report 190.
- Lenkin, Todd. Development Aide II. County of El Dorado, Air Quality Management District, Placerville, CA. February 14, 2018—e-mail to Austin Kerr of Ascent Environmental regarding odor complaints associated with boating on Lake Tahoe.
- OEHHA. See Office of Environmental Health Hazard Assessment.
- Office of Environmental Health Hazard Assessment. 2015 (February). Air Toxics Hot Spots Program Risk Assessment Guidelines. Available: https://oehha.ca.gov/air/crnr/notice-adoption-air-toxics-hot-spots-program-guidance-manual-preparation-health-risk-0. Accessed February 11, 2018.
- Springsteen, Bruce. Associate Engineer. Placer County Air Pollution Control District, Auburn, CA. February 13, 2018—e-mail to Austin Kerr of Ascent Environmental regarding odor complaints associated with boating on Lake Tahoe.
- Tahoe Regional Planning Agency. 2016. 2015 Threshold Evaluation. Chapter 2. Air Quality. Available at: http://www.trpa.org/regional-plan/threshold-evaluation/. Accessed February 2, 2018.

TRPA. See Tahoe Regional Planning Agency.



——. 2017a (November). California's 2017 Climate Change Scoping Plan: The Strategy for Achieving California's 2030 Greenhouse Gas Target. Adopted by the California Air Resources Board on December 14, 2017. Available: https://www.arb.ca.gov/cc/scopingplan/scopingplan.htm. Accessed February 15, 2018.

——. 2017b. California Greenhouse Gas Emissions Inventory—2017 Edition. Available at https://www.arb.ca.gov/cc/inventory/data/data.htm. Last updated on June 6, 2017. Accessed February 14, 2018.

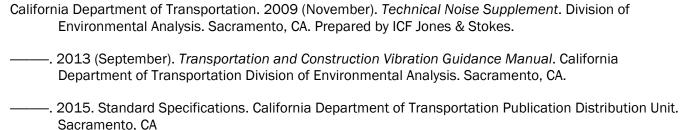
———. 2017c. Documentation of California's 2000-2015 GHG Inventory — Index. Available: https://www.arb.ca.gov/cc/inventory/doc/doc_index.php. Lat modified June 6, 2017.Accessed February 14, 2018.

California Natural Resources Agency. 2017 (May). DRAFT REPORT: Safeguarding California Plan: 2017 Update. Available: http://resources.ca.gov/climate/safeguarding/. Accessed June 19, 2017.

- CARB. See California Air Resources Board.
- CNRA. See California Natural Resources Agency.
- EPA. See U.S. Environmental Protection Agency.
- Intergovernmental Panel on Climate Change. 2013. Carbon and Other Biogeochemical Cycles. In: Climate Change 2013: The Physical Science Basis. Contribution of Working Group I to the Fifth Assessment Report of the Intergovernmental Panel on Climate Change. Available: https://www.ipcc.ch/pdf/assessment-report/ar5/wg1/WGIAR5_SPM_brochure_en.pdf. Accessed January 3, 2017.
- ——. 2014. Climate Change 2014 Synthesis Report Summary for Policymakers. Geneva, Switzerland. Available: https://www.ipcc.ch/pdf/assessment-report/ar5/syr/AR5_SYR_FINAL_SPM.pdf. Accessed January 3, 2017.
- IPCC. See Intergovernmental Panel on Climate Change.
- NCCAC. See Nevada Climate Change Advisory Committee.
- NDEP. See Nevada Division of Environmental Protection.
- Nevada Climate Change Advisory Committee. 2008 (May). Governor Jim Gibbons' Nevada Climate Change Advisory Committee Final Report. http://www.epa.gov/statelocalclimate/documents/pdf/nevada_final_report.pdf
- Nevada Division of Environmental Protection. 2017. Nevada Statewide Greenhouse Gas Emissions Inventory and Projections, 1990-2030. Available at https://ndep.nv.gov/uploads/air-pollutants-docs/GHG_Report_2016.pdf. Accessed February 12, 2018.
- Tahoe Regional Planning Agency. 2012 (December). Regional Plan. Available at: http://www.trpa.org/wp-content/uploads/Adopted-Regional-Plan_20160614_Clean.pdf. Accessed February 13, 2018.
- ——. 2016. 2015 Threshold Evaluation. Chapter 2. Air Quality. Available at: http://www.trpa.org/regional-plan/threshold-evaluation/. Accessed February 2, 2018.
- ——. 2017 (April). Linking Tahoe: Regional Transportation Plan and Sustainable Communities Strategy. Available at: http://www.trpa.org/regional-plan/regional-transportation-plan/. Accessed February 12, 2018.
- TRPA. See Tahoe Regional Planning Agency.
- U.S. Environmental Protection Agency. 2018a (February). Electric Utility Generating Units: Repealing the Clean Power Plan: Proposal. Available: https://www.epa.gov/stationary-sources-air-pollution/electric-utility-generating-units-repealing-clean-power-plan-0. Last updated February 1, 2018. Accessed February 7, 2018.
- ——. 2018b. Midterm Evaluation of Light-Duty Vehicle Greenhouse Gas Emissions Standards for Model Years 2022-2025. Available: https://www.epa.gov/regulations-emissions-vehicles-and-engines/midterm-evaluation-light-duty-vehicle-greenhouse-gas. Last updated January 10, 2018. Accessed February 15, 2018.

Wade, Samuel. Branch Chief, Transportation Fuels Branch, Industrial Strategies Division, California Air Resources Board. Sacramento, CA. February 9, 2017—e-mail to Austin Kerr of Ascent Environmental confirming that the Low-Carbon Fuel Standard applies to fuels used by recreational watercraft and other off-road equipment.

Chapter 12, "Noise"



Caltrans. See California Department of Transportation.

Egan, M. D. 2007. Architectural Acoustics. J. Ross Publishing. Fort Lauderdale, FL.

Federal Highway Administration. 2006 (January). *Roadway Construction Noise Model User's Guide*. U.S. Department of Transportation. Cambridge, MA.

Federal Transit Administration. 2006. Transit Noise and Vibration Impact Assessment. Washington, D.C.

FHWA. See Federal Highway Administration.

FTA. See Federal Transit Administration.

Su	gional Planning Agency. 2012 (December). Lake Tahoe Regional Transportation Plan and ustainable Communities Strategy Mobility 2035. Stateline, NV. Available: tp://www.trpa.org/regional-plan/regional-transportation-plan/ . Accessed January 30, 2018.
——. 20	13. Standard Conditions of Approval for Grading Projects.
——. 20	016 (December). Final 2015 Threshold Evaluation. Stateline, NV.
——. 20	17. TRPA Shorezone Noise Monitoring Summary (2009–2017). Stateline, NV 89449.
——. 20	018. Annual boating activity data. Personal communication (email) between Dennis Zabaglo and

Matt Driscoll of TRPA and Ascent Environmental. Email communication on April 18, 2018 and

TRPA. See Tahoe Regional Planning Agency.

February 8, 2018.

Chapter 13, "Automotive Transportation and Circulation"

California Department of Transportation. 2012. Transportation Corridor Concept Reports.

Caltrans. See California Department of Transportation.

Haefer. Reid. Data Modeler/Analyst. Tahoe Regional Planning Agency, NV. January 18, 2018—email to Zachary Miller of Ascent Environmental regarding vehicle miles traveled and trip length estimates for the Shoreline Plan EIS.

Joint Fact-Finding Committee. 2017. Memo to Joint Fact-Finding Committee. Shoreline Plan EIS – Approach for Estimating Watercraft Use and Emissions. Available: http://shorelineplan.org/wp-content/uploads/2017/11/Watercraft-Use-and-Emissions-Memo final 11 3 2017.pdf

- Placer County and Tahoe Regional Planning Agency. 2017 (January). Placer County Tahoe Basin Areas Plan and Tahoe City Lodge Project Final EIR/EIS. Stateline, NV. Available: http://www.trpa.org/document/projects-plans/.
- Placer County and TRPA. See Placer County and Tahoe Regional Planning Agency.
- Tahoe Regional Planning Agency. 2012 (December). Lake Tahoe Regional Transportation Plan and Sustainable Communities Strategy Mobility 2035. Stateline, NV. Available: http://www.trpa.org/regional-plan/regional-transportation-plan/. Accessed January 19, 2018.
- ——. 2016 (December). 2015 Threshold Evaluation Report. Stateline, NV. Available: http://www.trpa.org/regional-plan/threshold-evaluation/. Accessed January 19, 2018.
- ——. 2017a (April). Linking Tahoe: Regional Transportation Plan and Sustainable Communities Strategy. Stateline, NV. Available: http://www.trpa.org/regional-plan/regional-transportation-plan/. Accessed January 19, 2018.
- ———. 2017b (February). Linking Tahoe: Regional Transportation Plan and Sustainable Communities Strategy: Initial Study / Mitigated Negative Declaration / Initial Environmental Checklist / Finding of No Significant Effect. Stateline, NV. Available: http://www.trpa.org/regional-plan/regional-transportation-plan/. Accessed January 19, 2018.

TRPA. See Tahoe Regional Planning Agency.

Chapter 14, "Terrestrial Biological Resources (Wildlife and Vegetation)"

- California Native Plant Society. 2015. Electronic Inventory of Rare and Endangered Vascular Plants of California.
- California Natural Diversity Database. 2018. Rarefind: A Database Application for the Use of the California Department of Fish and Game's Natural Diversity Database. California Natural Heritage Division, California Department of Fish and Wildlife. Sacramento, CA.
- CNDDB. See California Natural Diversity Database.
- CNPS. See California Native Plant Society.
- Knight, R.L. and D.N. Cole. 1995. *Wildlife Responses to Recreationists*. Pages 51-69 in Knight, R.L. and K.J. Gutzwiller, editors, Wildlife and Recreationists, Island Press, Covelo, CA.
- Korschgen, C.E. and R.B. Dahlgren. 1992. *Human Disturbances of Waterfowl: Causes, Effects, and Management*. Report 13.2.15. Fish and Wildlife Leaflet. Washington, DC. USGS Publications Warehouse. Available at: http://pubs.er.usgs.gov/publication/2000076.
- Levenson, H. and J.R. Koplin. 1984. Effects of human activity on productivity of nesting ospreys. *Journal of Wildlife Management* 48(4):1374-1377.
- Pavlik, B., D. Murphy, and the Tahoe Yellow Cress Technical Advisory Group. 2002. *Conservation Strategy for Tahoe Yellow Cress (Rorippa subumbellata)*. Tahoe Regional Planning Agency. Stateline, NV. August.

Poole, A.F., R. O. Bierregaard, and M. S. Martell. 2002. Osprey (*Pandion haliaetus*), The Birds of North America Online (A. Poole, Ed.). Ithaca: Cornell Lab of Ornithology; Retrieved from the *Birds of North America*. Available: http://bna.birds.cornell.edu/bna/species/683.

- Stanton, A. and B. Pavlik. 2009. Implementation of the Conservation Strategy for Tahoe Yellow Cress (Rorippa subumbellata) 2008 Annual Report. Prepared for the Tahoe Yellow Cress Adaptive Management Working Group. Prepared by BMP Ecosciences. San Francisco, CA. March.
- Stanton, A., and Tahoe Yellow Cress Adaptive Management Working Group and Executive Committee. 2015. Conservation Strategy for Tahoe Yellow Cress (Rorippa subumbellata). USDA Forest Service Pacific Southwest Research Station. Albany, CA. October 23.

Tahoe	Regional Planning Agency. 2002. 2001 Threshold Evaluation Draft. Stateline, NV. July. Available at: http://www.trpa.org/regional-plan/threshold-evaluation/
	2012. Code of Ordinances. Stateline, NV.
	2016. 2015 Threshold Evaluation. Stateline, NV. December. Available at: http://www.trpa.org/regional-plan/threshold-evaluation/

TRPA. See Tahoe Regional Planning Agency.

- U.S. Fish and Wildlife Service. 2007. Protection of Eagles; Definition of "Disturb." *Federal Register*, Vol. 72, No. 107:31156. Department of Interior.
- _____. 2018. Information, Planning, and Conservation System (IPaC) Trust Resources Report for the TRPA Shoreline EIS.
- USFWS. See U.S. Fish and Wildlife Service.
- Van Daele, L.J. and H.A. Van Daele. 1982. Factors affecting the productivity of ospreys nesting in west-central Idaho. *Condor* 84:292-299.

Chapter 15, "Public Health and Safety"

- Almos, Greg. Deputy Sheriff. El Dorado County Sheriff's Office, Placerville, CA. January 18, 2018—telephone discussion with Angela Xiong of Ascent Environmental regarding emergency response capacity at Lake Tahoe.
- Baker, Scott. Fire Chief. Tahoe-Douglas Fire Protection District, Zephyr Cove, CA. February 5, 2018 telephone discussion with Angela Xiong of Ascent Environmental regarding emergency response capacity at Lake Tahoe.
- Baxter, Michelle. Lieutenant. Placer County Sheriff's Office, Auburn, CA. February 27, 2018—telephone discussion with Angela Xiong of Ascent Environmental regarding emergency response capacity at Lake Tahoe.
- Bello, Michelle. Sergeant. Washoe County Sheriff's Office, Reno, NV. February 5, 2018—telephone discussion with Angela Xiong of Ascent Environmental regarding emergency response capacity at Lake Tahoe.
- Bieber, Shane. United States Coast Guard, Tahoe City, CA. January 19, 2018—telephone discussion with Angela Xiong of Ascent Environmental regarding emergency response capacity at Lake Tahoe.

Bryant, W. A. and E. W. Hart. 2007. Fault-Rupture Hazard Zones in California: Alquist-Priolo Earthquake Fault Zoning Act with Index to Earthquake Fault Zones Maps. (Special Publication 42 Interim Revision 2007). Sacramento, California: California Division of Mines and Geology.

- California Department of Toxic Substances Control. 2011. *Treated Wood Waste Management in California, AB* 1353 *Implementation Report, June* 2011. California Environmental Protection Agency.
- California Division of Boating and Waterways. 2016a. 2016 California Recreational Boating Accident General Statistics for Northern California.
- ———. 2016b. 2016 California Recreational Boating Accident Statistics.
- California Geological Survey. 2005. Earthquake Shaking Potential Map of Eastern California and Western Nevada, CGS Map Sheet 56.
- Carson City. 2016. Carson City Hazard Mitigation Plan. Prepared by RO Anderson, Minden, NV.
- CGS. See California Geological Survey.
- DBW. See California Division of Boating and Waterways.
- dePolo, C. M., J. G. Anderson, D. M. dePolo, and J. G. Price. 1997. Earthquake Occurrence in the Reno-Carson City Urban Corridor. Seismological Research Letters 68:401–412. May/June.
- Dougherty, Kathleen. Police Records Supervisor. City of South Lake Tahoe Police Department, South Lake Tahoe, CA. January 18, 2018—telephone discussion with Angela Xiong of Ascent Environmental regarding emergency response capacity at Lake Tahoe.
- Douglas County. 2015. Douglas County Local Hazard Mitigation Plan, Comprehensive Update.
- Drennan, J. and Meston, J. Battalion Chief and Fire Chief. City of South Lake Tahoe Fire Department, South Lake Tahoe, CA. February 6, 2018—telephone discussion with Angela Xiong of Ascent Environmental regarding emergency response capacity at Lake Tahoe.
- DTSC. See California Department of Toxic Substances Control.
- El Dorado County. 2004. El Dorado County Multi-Jurisdiction Hazard Mitigation Plan.
- Gerren, Gary. Fire Chief. Fallen Leaf Lake Fire Protection District, South Lake Tahoe, CA. January 18, 2018 telephone discussion with Angela Xiong of Ascent Environmental regarding emergency response capacity at Lake Tahoe.
- Green, Carol. Captain. North Lake Tahoe Fire Protection District, Incline Village, NV. January 18, 2018—telephone discussion with Angela Xiong of Ascent Environmental regarding emergency response capacity at Lake Tahoe.
- Hekhuis, Dave. Battalion Chief. Lake Valley Fire Protection District, South Lake Tahoe, CA. February 5, 2018—telephone discussion with Angela Xiong of Ascent Environmental regarding emergency response capacity at Lake Tahoe.
- Ichinose, G.A., Anderson J.G., Satake, K., Schweickert, R.A., Lahren, M.M. 2000. *The potential hazard from tsunami and seiche waves generated by large earthquakes within Lake Tahoe, California-Nevada.* Geophysical Research Letters, Vol. 27, No. 8, Pages 1203-1206, April 15, 2000.
- Lake Tahoe Response Plan Area Committee. 2014. Lake Tahoe Geographic Response Plan.

- NDEP. See Nevada Department of Environmental Protection.
- NDOW. See Nevada Department of Wildlife.
- Nevada Department of Environmental Protection. 2018. Site Cleanup Database, Open Cases. Available: https://ndep.nv.gov/environmental-cleanup/site-cleanup-program/site-cleanup-database. Accessed February 5, 2018.
- Nevada Department of Wildlife. 2016. Nevada Boating Accident Report.
- Placer County. 2016. Placer County Local Hazard Mitigation Plan Update, March 2016.
- Placke, Chris. Fire Captain. CAL FIRE Amador-El Dorado Unit, South Lake Tahoe, CA. February 28, 2018—telephone discussion with Angela Xiong of Ascent Environmental regarding emergency response capacity at Lake Tahoe.
- Reclamation, See U.S. Bureau of Reclamation.
- Segale, H. and J. Cobourn. 2005. UNR Scientists Study Earthquake Faults at Tahoe. University of Nevada Cooperative Extension Newsletter. July 15.
- Simons, Steve. Division Chief/Chief Operations Officer. North Tahoe Fire Protection District, Tahoe City, CA. January 19, 2018—telephone discussion with Angela Xiong of Ascent Environmental regarding emergency response capacity at Lake Tahoe.
- Skibinski, Ronald. Deputy Sheriff. Douglas County Sheriff's Office, Minden, NV. February 6, 2018—telephone discussion with Angela Xiong of Ascent Environmental regarding emergency response capacity at Lake Tahoe.
- State Water Resources Control Board. 2015. *Geotracker*. Available: https://geotracker.waterboards.ca.gov/. Accessed February 5, 2018.
- SWRCB. See State Water Resources Control Board.
- Tahoe Regional Planning Agency. 2004. Lake Tahoe Shorezone Ordinance Amendments Draft EIS.
- ———. 2016. Summary of Water Access for Marinas and Public Boat Ramps. Prepared September 29, 2016 for the Shoreline Steering Committee.
- TRPA. See Tahoe Regional Planning Agency.
- Upham, Zip. Public Affairs Officer. U.S. Navy, Fallon, NV. February 20, 2018—telephone discussion with Angela Xiong of Ascent Environmental regarding emergency response capacity at Lake Tahoe.
- U.S. Bureau of Reclamation. 2015. Truckee Basin Study; Basin Study Report. U.S. Department of the Interior. Available:
 https://www.usbr.gov/watersmart/bsp/docs/finalreport/truckee/tbsbasinstudy.pdf. Accessed. February 5, 2018.
- U.S. Coast Guard. 2016. 2016 Recreational Boating Statistics. COMDTPUB P16754.30. U.S. Department of Homeland Security.
- U.S. Geological Survey and California Geological Survey. 2006. Quaternary fault and fold database for the United States, accessed 3 October, 2011, from USGS web site: http://earthquakes.usgs.gov/regional/qfaults/.

USGS and CGS. See U.S. Geological Survey and California Geological Survey.

Washoe County. 2015. Washoe County Regional Hazard Mitigation Plan. Prepared by RO Anderson. Minden, NV.

Wooldridge, Allen. Ranger. Nevada State Parks, Carson City, NV. February 26, 2018—telephone discussion with Angela Xiong of Ascent Environmental regarding emergency response capacity at Lake Tahoe.

Chapter 16, "Cultural Resources"

Tahoe Regional Planning Agency. 2011. TRPA Code of Ordinances. Adopted November 15.

——. 2012 (April). *Regional Plan*. Available at: http://www.trpa.org/wp-content/uploads/1_Regional_Plan_Goals__Policies_Clean.pdf. Accessed February 13, 2018.

———. 2016 (June). Placer County Tahoe Basin Area Plan and Tahoe City Lodge Project Draft EIR/EIS.

TRPA. See Tahoe Regional Planning Agency.

Chapter 17, "Cumulative Impacts"

- Bailey, Robert G. 1974. Land-Capability Classification of the Lake Tahoe Basin, California-Nevada. South Lake Tahoe, CA.
- Beachler, M., and D. F. Hill. 2003. Stirring up trouble? Resuspension of bottom sediments by recreational watercraft. *Lake and Reservoir Management* 19(1):15–25.
- California Air Resources Board. 2014 (November). Appendix J: Recreational Watercraft Emissions Inventory Methodology.
- CARB. See California Air Resources Board.
- Lahontan and NDEP. See Lahontan Regional Water Quality Control Board and Nevada Division of Environmental Protection.
- Lahontan Regional Water Quality Control Board and Nevada Division of Environmental Protection. 2010 (November). Final Lake Tahoe Total Maximum Daily Load. South Lake Tahoe, CA and Carson City, NV.

Tahoe Regional Planning Agency. 2012 (April). Regional Plan Update Environmental Impact Statement.

———. 2017 (April). Linking Tahoe: Regional Transportation Plan.

——. 2016a (December). 2015 Threshold Evaluation.

TRPA. See Tahoe Regional Planning Agency.

Chapter 18, "Other TRPA-Mandated Sections"

No sources are cited in this chapter.

This page intentionally left blank.